LO: To know the physical features of Italy

Use a range of resources to identify the key physical and human features of a location. Name and locate the countries of Europe and identify their main physical and human characteristics. Describe geographical similarities and differences between countries.

# Use the link below to look at the world map and globe.



Look at the maps on your sheet. Can you find Great Britain? Can you find Italy?

Look for similarities and differences between the two countries.

## Each slide shows a different type of map which we can use to compare Italy and the UK.


Look at each map and write down what each map tells you about each country, noting their similarities and differences.

> <u>LO to know the physical features of Italy</u> Use a range of resources to identify the key physical and human features of a Incation Name and lacate the countries of Europe and identify their main physical and human characteristics Describe geographical similarities and differences between countries.

Tapalagical Map: the calaurs shaw haw high ar law the land is




| Haw is | teep is the | land in the | UK z | and Italy? |
|--------|-------------|-------------|------|------------|
|--------|-------------|-------------|------|------------|



<u>Climate Map</u>: the calaurs shaw haw hat ar cald it is




| What i | is the | .climate | in | the | UK | .and | Italy? |
|--------|--------|----------|----|-----|----|------|--------|
|        |        |          |    |     |    |      |        |



Satellite Map: how Earth is seen from space

What surrounds the borders of Italy and the UK?





| And And                           |      |  |
|-----------------------------------|------|--|
| Sec. "                            |      |  |
| and and a second                  |      |  |
| Statempt                          |      |  |
| and the                           |      |  |
| The same                          |      |  |
| Brington Lange                    |      |  |
| Street, or other street, or other | <br> |  |
| Inderstan, Bully Annual           |      |  |
| the second second                 |      |  |

### World map showing the aceans and countries




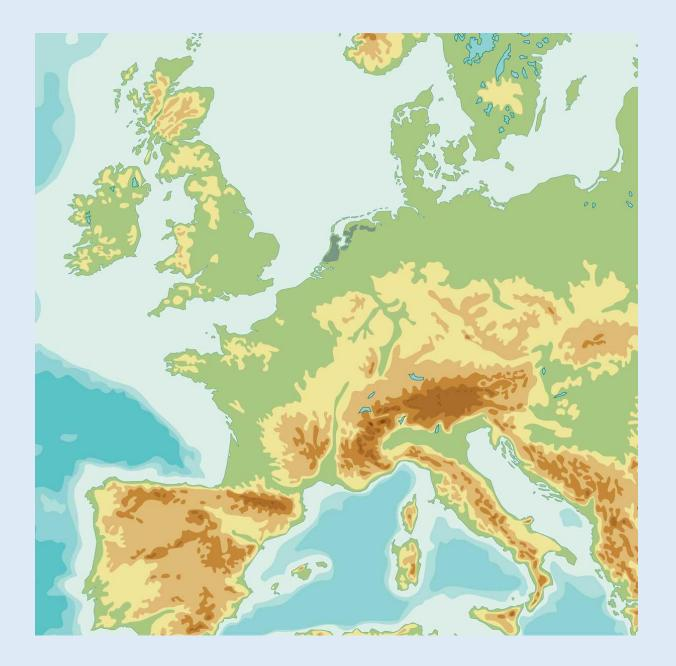
What continent is Italy and Great Britain part лl?

Which countries are clasest to Italy?

What are the major cities in Italy?

Palitical Map: marks aut the major cities of the country

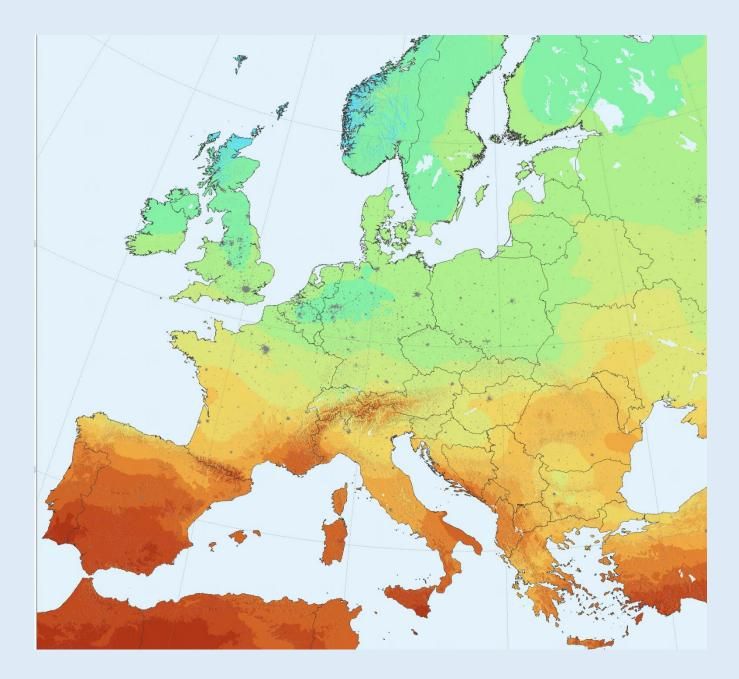




<u>Topological Map</u>: the colours show how high or low the land is

<u>Key</u> Orange- Very steep Yellow- Steep Green- Flat

How steep is the land in Italy compared to the UK?



<u>Climate Map</u>: the colours show how hot or cold it is

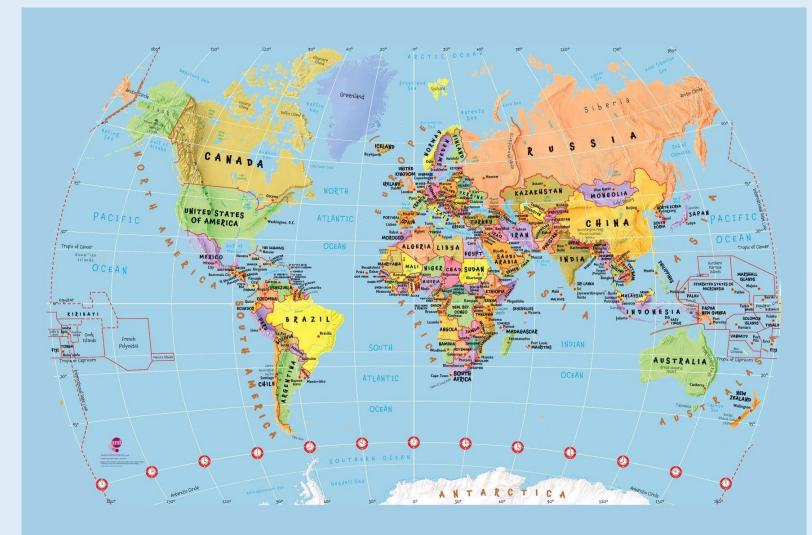
<u>Key</u> Red- Hot temperature Orange-Yellow-Green- Cooler temperature

## Satellite Map: how Earth is seen from space



What surrounds the borders of the countries?

## World map showing the oceans and countries



What continent is Italy and Great Britain part of?

Which countries are closest to Italy? <u>Political Map</u>: marks out the major cities of the country



Name some cities in Great Britain.

Name some cities in Italy. Look at an atlas. If you don't have one available, you can use this link to use one online: https://kids.britannica.com/kids/browse/atlas Using the key below, what physical features can you find in Italy?

## PHYSICAL MAP SYMBOLS

